

#17-83: Arbor Falls Plat 3 Easement Vacation



Roads

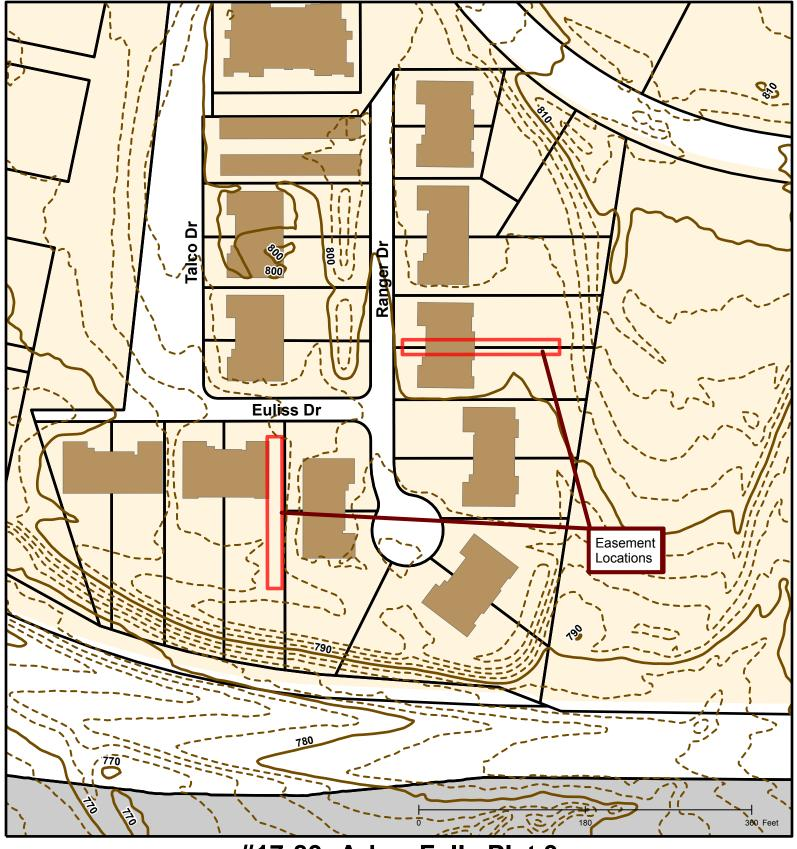
Scenic Route

100-Year Floodplain

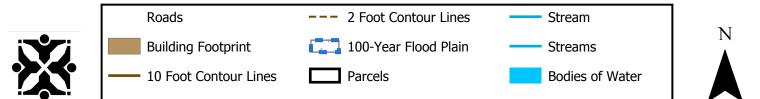
U-C Benton Stephens Urban Conservation District

N

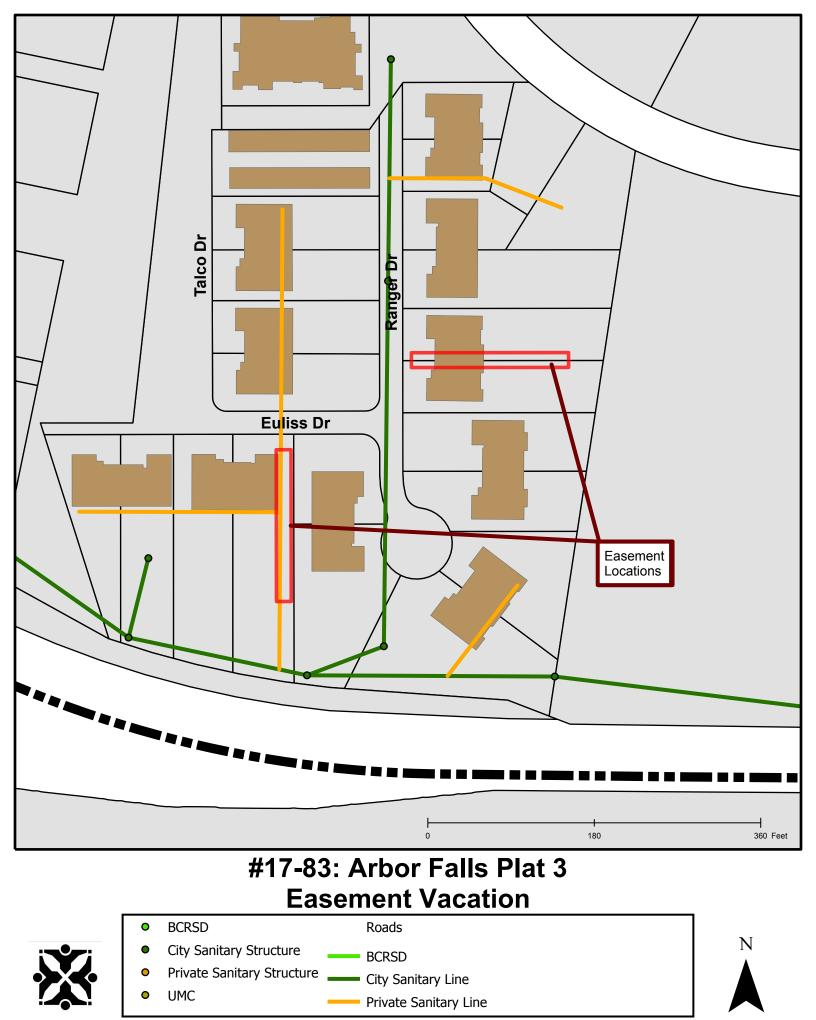
Parcel Data Source: Boone County Assessor Created by The City of Columbia - Community Development Department Hillshade Data: Boone County GIS Office 2015 Imagery: Boone County Assessor's Office



#17-83: Arbor Falls Plat 3 Easement Vacation



Parcel Data Source: Boone County Assessor Created by The City of Columbia - Community Development Department Hillshade Data: Boone County GIS Office 2015 Imagery: Boone County Assessor's Office



Parcel Data Source: Boone County Assessor Created by The City of Columbia - Community Development Department Hillshade Data: Boone County GIS Office 2015 Imagery: Boone County Assessor's Office