
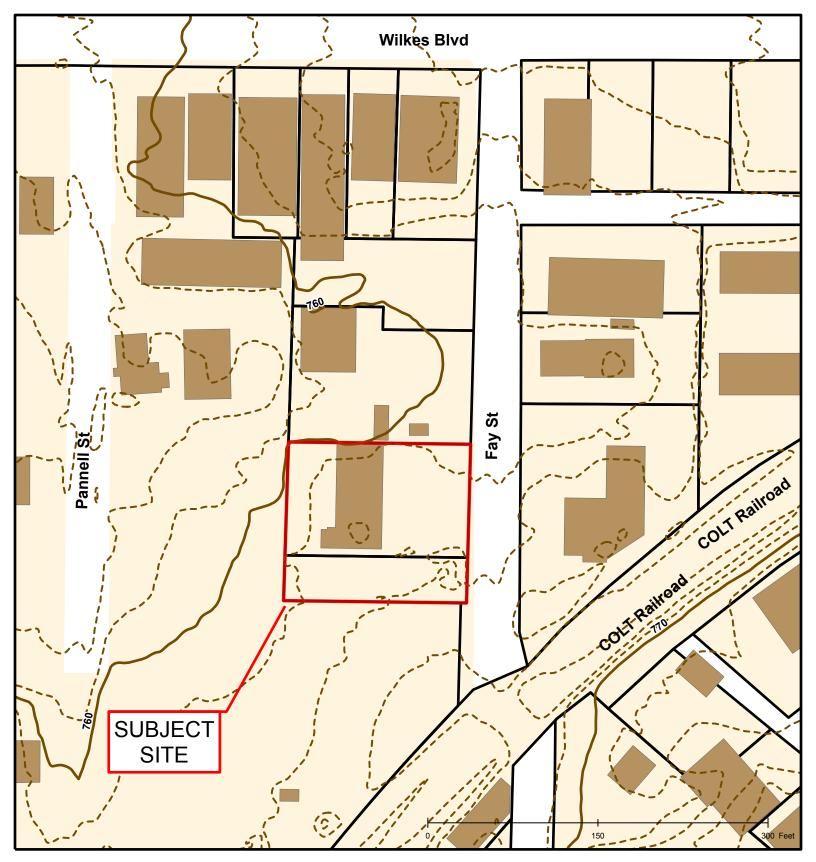


#18-132: Harbison's Second Addition Rezoning

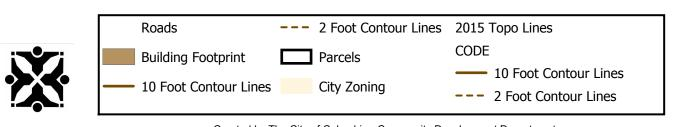








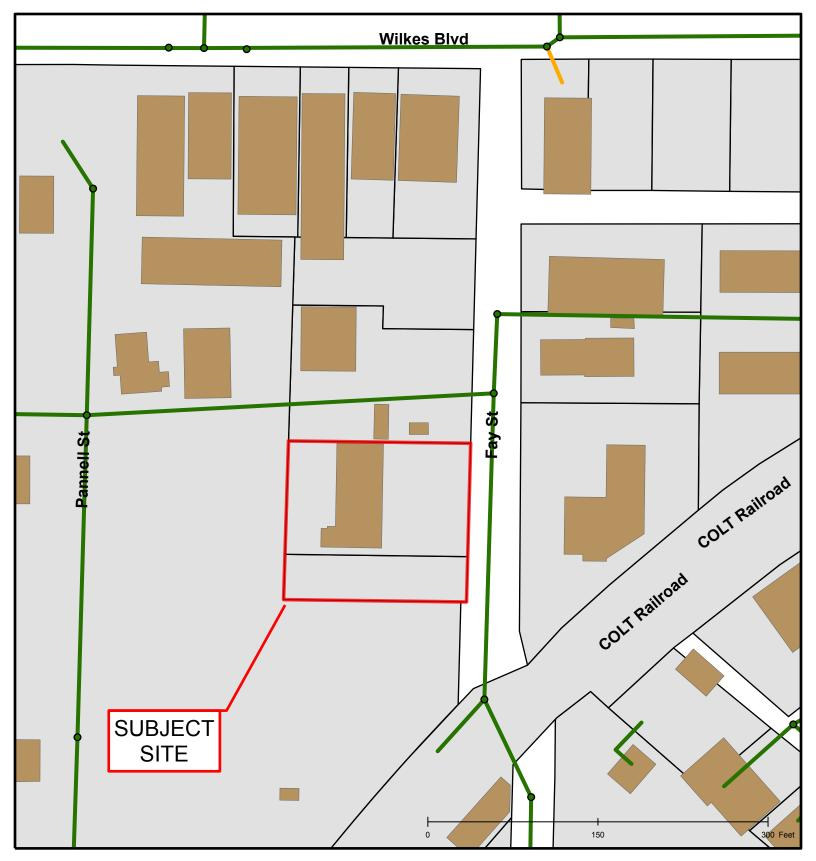
#18-132: Harbison's Second Addition Rezoning



Parcel Data Source: Boone County Assessor



Hillshade Data: Boone County GIS Office



#18-132: Harbison's Second Addition Rezoning



•	City Sanitary Structure	Private Sanitary Line	Parcels
	Roads	Columbia City Limit	CityViewparcels
	City Sanitary Line	Building Footprint	

