

Case # 186-2021: 2518 E Business Loop Final Plat

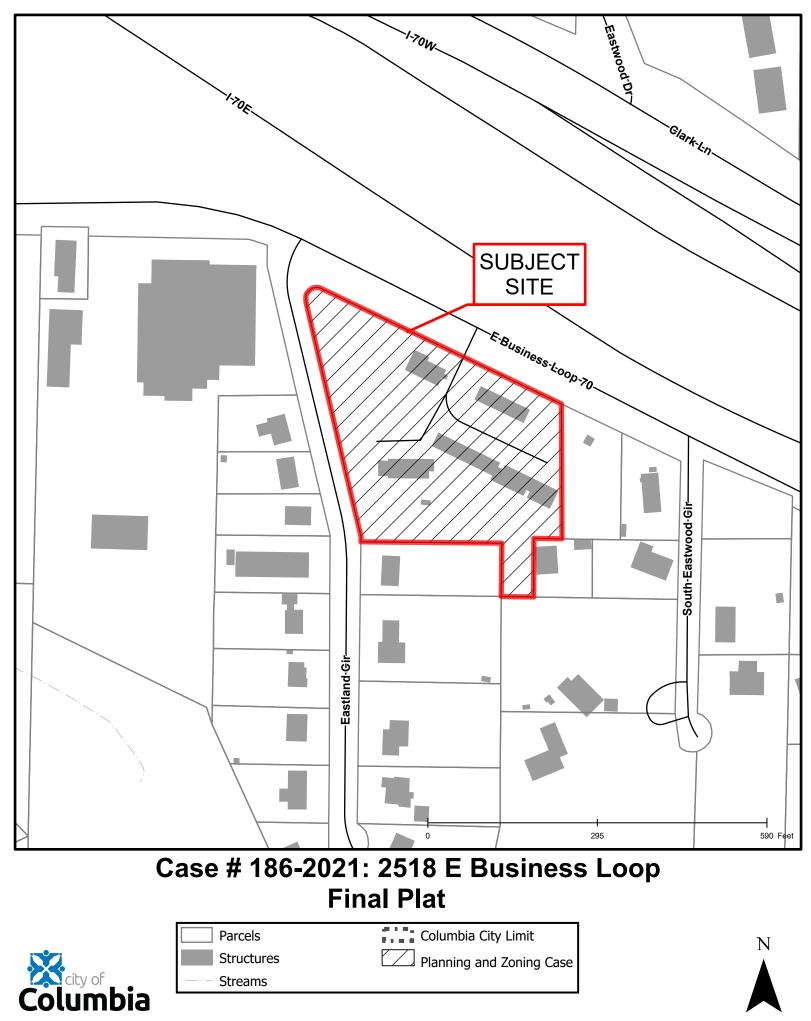


City Zoning Parcels Columbia City Limit

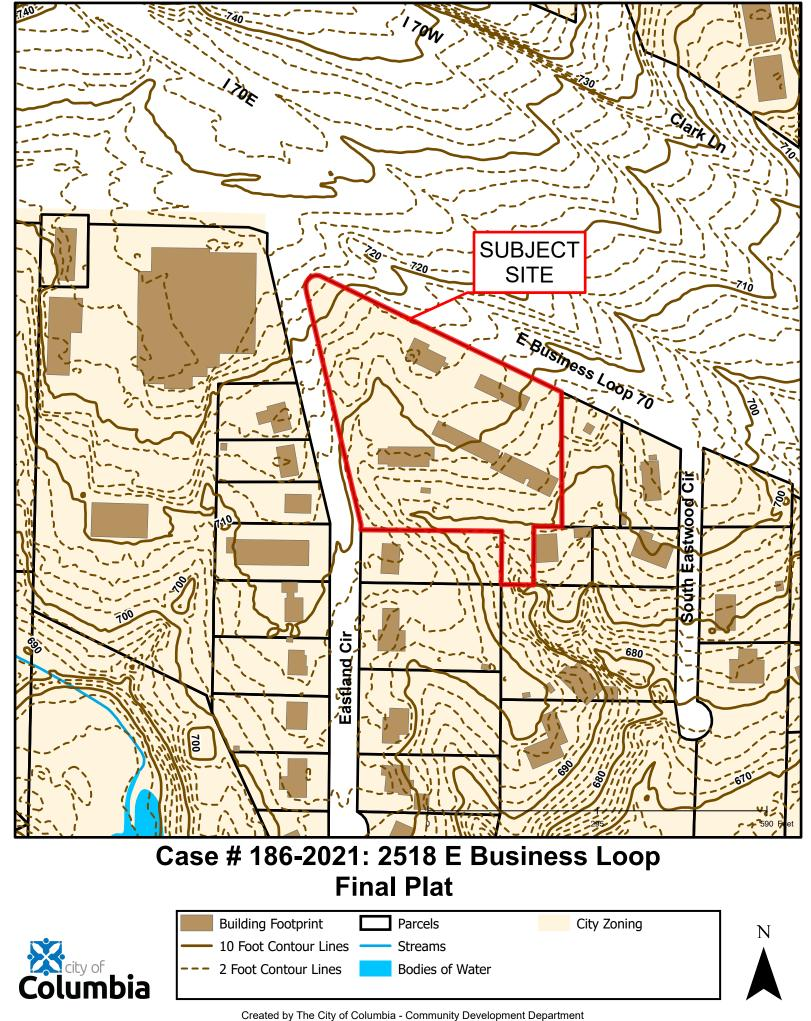


N

Created by The City of Columbia - Community Development Department 2017 Imagery: Boone County Assessor's Office

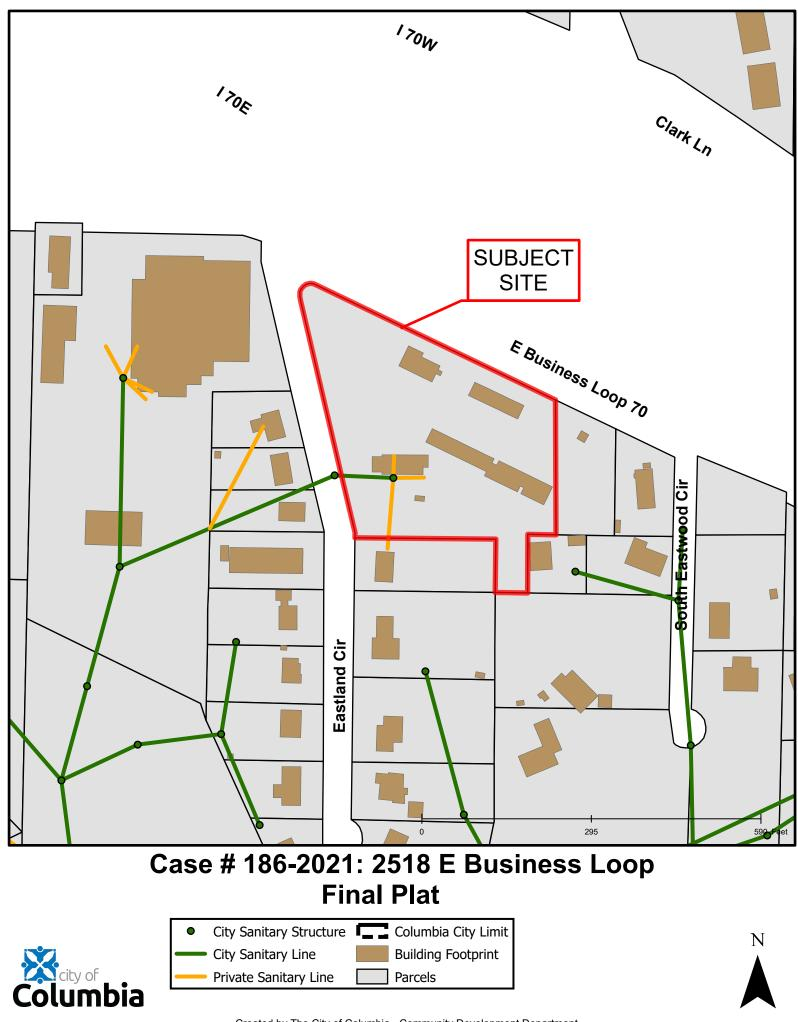


Created by The City of Columbia - Community Development Department 2017 Imagery: Boone County Assessor's Office



Parcel Data Source: Boone County Assessor

2017 Imagery: Boone County Assessor's Office



Created by The City of Columbia - Community Development Department 2017 Imagery: Boone County Assessor's Office