
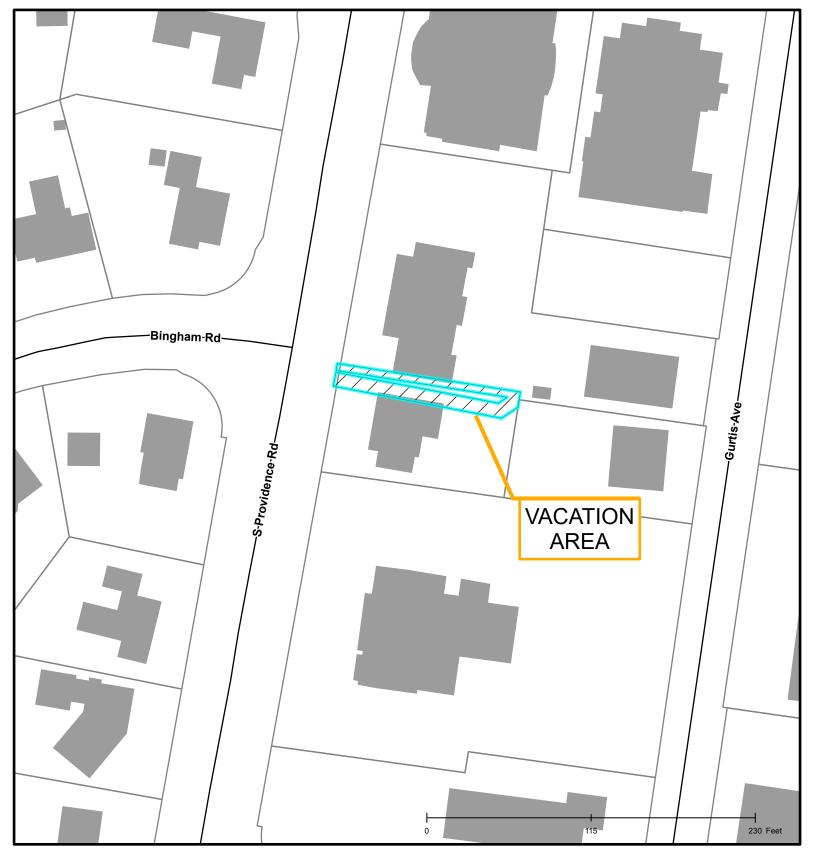


#79-2021: 906 S Providence Rd Easement Vacation







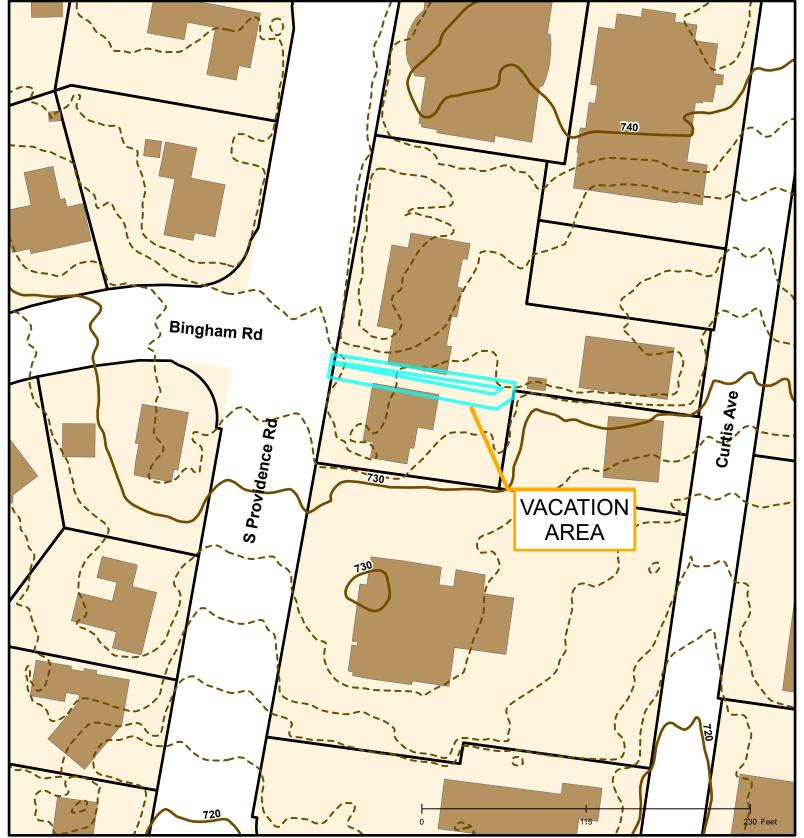


#79-2021: 906 S Providence Rd Easement Vacation



Parcels	Columbia City Limit
Structures	Planning and Zoning Case





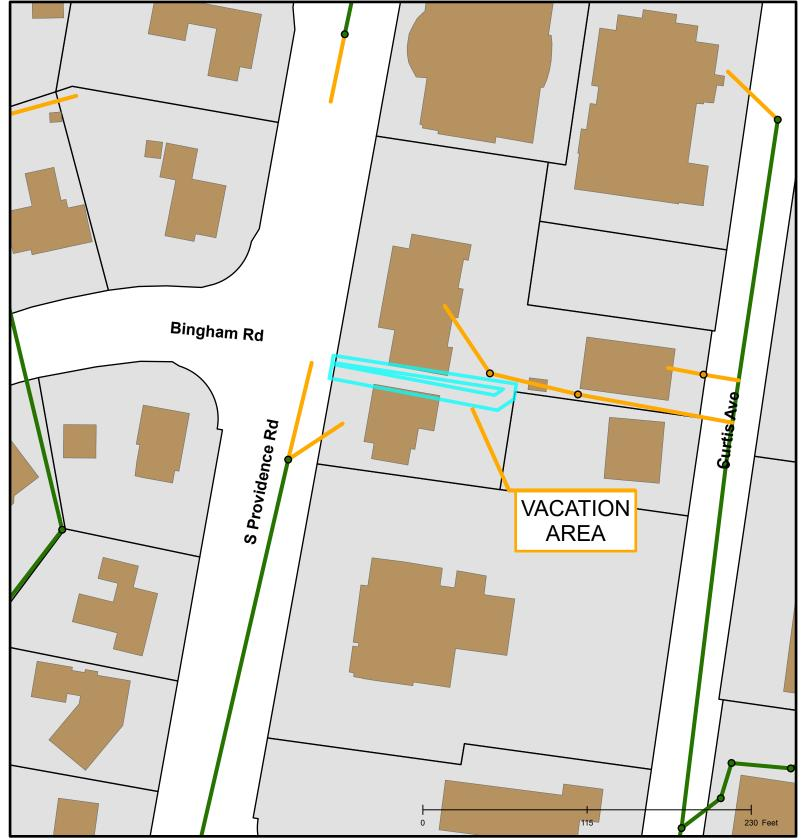
#79-2021: 906 S Providence Rd Easement Vacation



Building Footprint Parcels 2015 Topo Lines

--- 10 Foot Contour Lines City Zoning
--- 2 Foot Contour Lines 10 Foot Contour Lines

Hillshade Data: Boone County GIS



#79-2021: 906 S Providence Rd **Easement Vacation**



City Sanitary Structure Private Sanitary Line **Private Sanitary Structure**

City Sanitary Line

Columbia City Limit

Building Footprint

