PRELIMINARY PLAT FOR LEGACY FARMS

A MAJOR SUBDIVISION LOCATED IN SECTION 34, TOWNSHIP 48 NORTH, RANGE 13 WEST & THE NORTHWEST QUARTER OF SECTION 3, TOWNSHIP 47 NORTH, RANGE 13 WEST. COLUMBIA, BOONE COUNTY, MISSOURI





CONSTRUCTION WITH SAID PLAT.

NOTES:

& LIGHT.

COOPERATIVE.

PHASES.

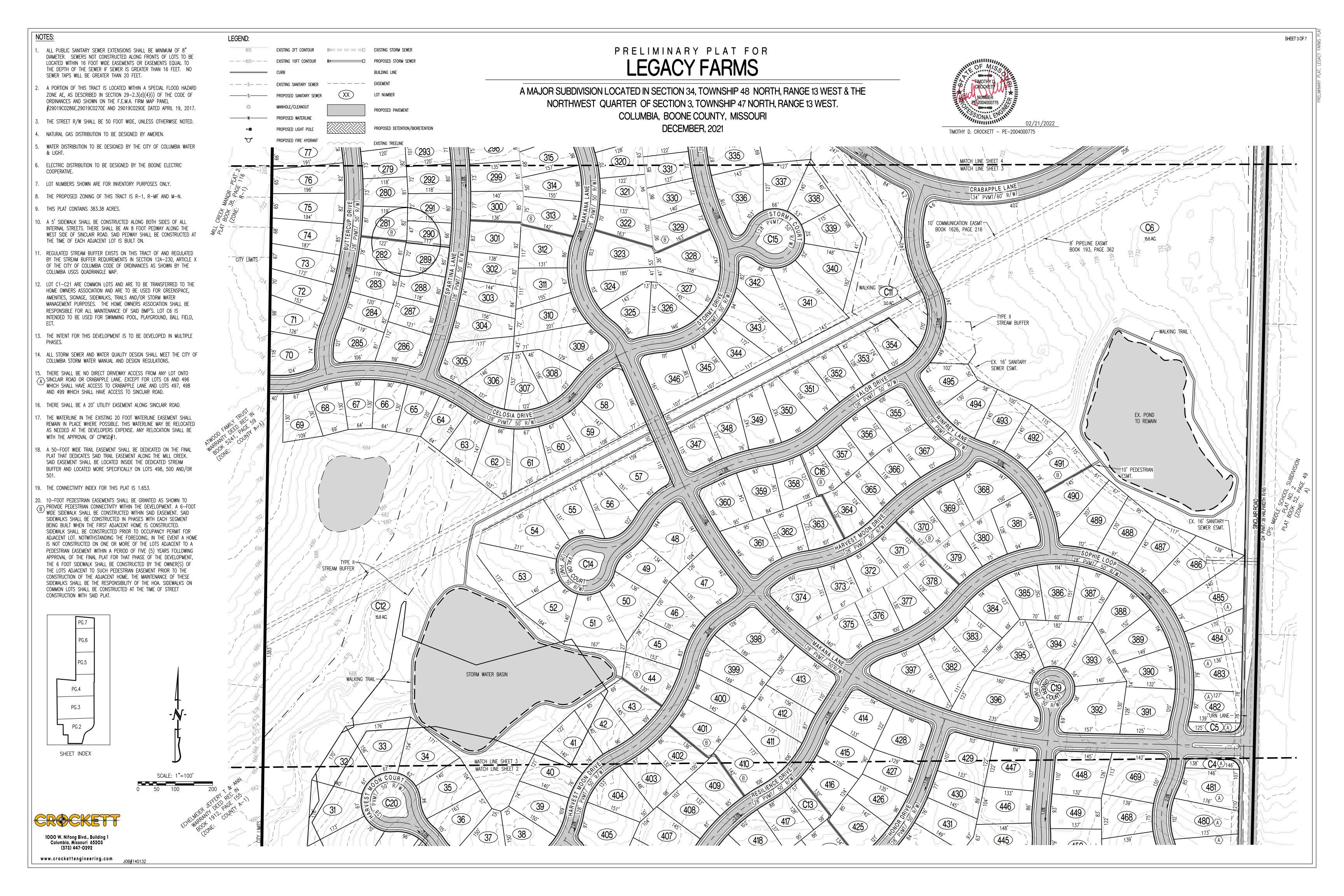
9. THIS PLAT CONTAINS 383.38 ACRES.

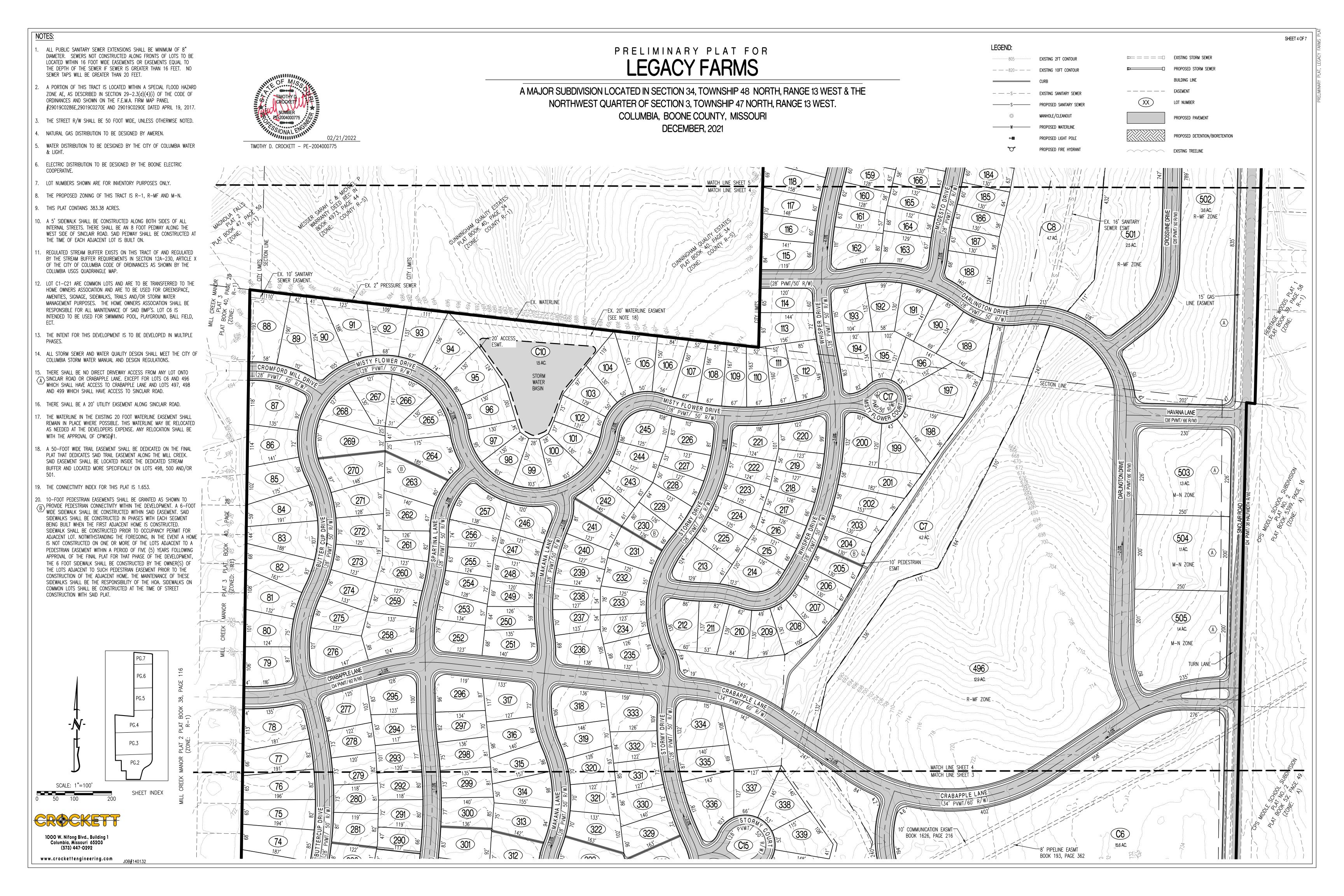
COLUMBIA USGS QUADRANGLE MAP.

WITH THE APPROVAL OF CPWSD#1.

1000 W. Nifong Blvd., Building 1 Columbia, Missouri 65203 (573) 447-0292

www.crockettengineering.com JOB#140132 TIMOTHY D. CROCKETT - PE-2004000775





NOTES:

- 1. ALL PUBLIC SANITARY SEWER EXTENSIONS SHALL BE MINIMUM OF 8"
 DIAMETER. SEWERS NOT CONSTRUCTED ALONG FRONTS OF LOTS TO BE
 LOCATED WITHIN 16 FOOT WIDE EASEMENTS OR EASEMENTS EQUAL TO
 THE DEPTH OF THE SEWER IF SEWER IS GREATER THAN 16 FEET. NO
 SEWER TAPS WILL BE GREATER THAN 20 FEET.
- 2. A PORTION OF THIS TRACT IS LOCATED WITHIN A SPECIAL FLOOD HAZARD ZONE AE, AS DESCRIBED IN SECTION 29–2.3(d)(4)(i) OF THE CODE OF ORDINANCES AND SHOWN ON THE F.E.M.A. FIRM MAP PANEL #29019C0286E,29019C0270E AND 29019C0290E DATED APRIL 19, 2017.
- 3. THE STREET R/W SHALL BE 50 FOOT WIDE, UNLESS OTHERWISE NOTED.
- 4. NATURAL GAS DISTRIBUTION TO BE DESIGNED BY AMEREN.
- 5. WATER DISTRIBUTION TO BE DESIGNED BY THE CITY OF COLUMBIA WATER & LIGHT.
- 6. ELECTRIC DISTRIBUTION TO BE DESIGNED BY THE BOONE ELECTRIC COOPERATIVE.
- 7. LOT NUMBERS SHOWN ARE FOR INVENTORY PURPOSES ONLY.
- 8. THE PROPOSED ZONING OF THIS TRACT IS R-1, R-MF AND M-N.
- 9. THIS PLAT CONTAINS 383.38 ACRES.
- 10. A 5' SIDEWALK SHALL BE CONSTRUCTED ALONG BOTH SIDES OF ALL INTERNAL STREETS. THERE SHALL BE AN 8 FOOT PEDWAY ALONG THE WEST SIDE OF SINCLAIR ROAD. SAID PEDWAY SHALL BE CONSTRUCTED AT THE TIME OF EACH ADJACENT LOT IS BUILT ON.
- 11. REGULATED STREAM BUFFER EXISTS ON THIS TRACT OF AND REGULATED BY THE STREAM BUFFER REQUIREMENTS IN SECTION 12A-23O, ARTICLE X OF THE CITY OF COLUMBIA CODE OF ORDINANCES AS SHOWN BY THE COLUMBIA USGS QUADRANGLE MAP.
- 12. LOT C1-C21 ARE COMMON LOTS AND ARE TO BE TRANSFERRED TO THE HOME OWNERS ASSOCIATION AND ARE TO BE USED FOR GREENSPACE, AMENITIES, SIGNAGE, SIDEWALKS, TRAILS AND/OR STORM WATER MANAGEMENT PURPOSES. THE HOME OWNERS ASSOCIATION SHALL BE RESPONSIBLE FOR ALL MAINTENANCE OF SAID BMP'S. LOT C6 IS INTENDED TO BE USED FOR SWIMMING POOL, PLAYGROUND, BALL FIELD,
- 13. THE INTENT FOR THIS DEVELOPMENT IS TO BE DEVELOPED IN MULTIPLE PHASES
- 14. ALL STORM SEWER AND WATER QUALITY DESIGN SHALL MEET THE CITY OF COLUMBIA STORM WATER MANUAL AND DESIGN REGULATIONS.
- 15. THERE SHALL BE NO DIRECT DRIVEWAY ACCESS FROM ANY LOT ONTO SINCLAIR ROAD OR CRABAPPLE LANE. EXCEPT FOR LOTS C6 AND 496 WHICH SHALL HAVE ACCESS TO CRABAPPLE LANE AND LOTS 497, 498 AND 499 WHICH SHALL HAVE ACCESS TO SINCLAIR ROAD.
- 16. THERE SHALL BE A 20' UTILITY EASEMENT ALONG SINCLAIR ROAD.
- 17. THE WATERLINE IN THE EXISTING 20 FOOT WATERLINE EASEMENT SHALL REMAIN IN PLACE WHERE POSSIBLE. THIS WATERLINE MAY BE RELOCATED AS NEEDED AT THE DEVELOPERS EXPENSE. ANY RELOCATION SHALL BE WITH THE APPROVAL OF CPWSD#1.
- 18. A 50-FOOT WIDE TRAIL EASEMENT SHALL BE DEDICATED ON THE FINAL PLAT THAT DEDICATES SAID TRAIL EASEMENT ALONG THE MILL CREEK. SAID EASEMENT SHALL BE LOCATED INSIDE THE DEDICATED STREAM BUFFER AND LOCATED MORE SPECIFICALLY ON LOTS 498, 500 AND/OR
- 19. THE CONNECTIVITY INDEX FOR THIS PLAT IS 1.653.
- 20. 10-FOOT PEDESTRIAN EASEMENTS SHALL BE GRANTED AS SHOWN TO PROVIDE PEDESTRIAN CONNECTIVITY WITHIN THE DEVELOPMENT. A 6-FOOT WIDE SIDEWALK SHALL BE CONSTRUCTED WITHIN SAID EASEMENT. SAID SIDEWALKS SHALL BE CONSTRUCTED IN PHASES WITH EACH SEGMENT BEING BUILT WHEN THE FIRST ADJACENT HOME IS CONSTRUCTED. SIDEWALK SHALL BE CONSTRUCTED PRIOR TO OCCUPANCY PERMIT FOR ADJACENT LOT. NOTWITHSTANDING THE FOREGOING. IN THE EVENT A HOME IS NOT CONSTRUCTED ON ONE OR MORE OF THE LOTS ADJACENT TO A PEDESTRIAN EASEMENT WITHIN A PERIOD OF FIVE (5) YEARS FOLLOWING APPROVAL OF THE FINAL PLAT FOR THAT PHASE OF THE DEVELOPMENT THE 6 FOOT SIDEWALK SHALL BE CONSTRUCTED BY THE OWNER(S) OF THE LOTS ADJACENT TO SUCH PEDESTRIAN EASEMENT PRIOR TO THE CONSTRUCTION OF THE ADJACENT HOME. THE MAINTENANCE OF THESE SIDEWALKS SHALL BE THE RESPONSIBILITY OF THE HOA. SIDEWALKS ON COMMON LOTS SHALL BE CONSTRUCTED AT THE TIME OF STREET CONSTRUCTION WITH SAID PLAT.

LEGACY FARMS

A MAJOR SUBDIVISION LOCATED IN SECTION 34, TOWNSHIP 48 NORTH, RANGE 13 WEST & THE NORTHWEST QUARTER OF SECTION 3, TOWNSHIP 47 NORTH, RANGE 13 WEST.

COLUMBIA. BOONE COUNTY, MISSOURI

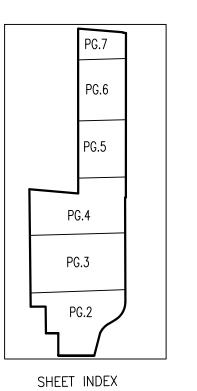
LEGEND:

805	EXISTING 2FT CONTOUR
— — — 820— — —	EXISTING 10FT CONTOUR
	CURB
- — -s- — -	EXISTING SANITARY SEWER
s	PROPOSED SANITARY SEWER
©	MANHOLE/CLEANOUT
w	PROPOSED WATERLINE
o- =	PROPOSED LIGHT POLE
~	PROPOSED FIRE HYDRANT
	EXISTING STORM SEWER
	PROPOSED STORM SEWER
	BUILDING LINE
	EASEMENT
XX	LOT NUMBER
	PROPOSED PAVEMENT

F

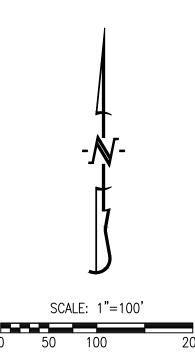
PROPOSED DETENTION/BIORETENTION

EXISTING TREELINE





TIMOTHY D. CROCKETT - PE-2004000775

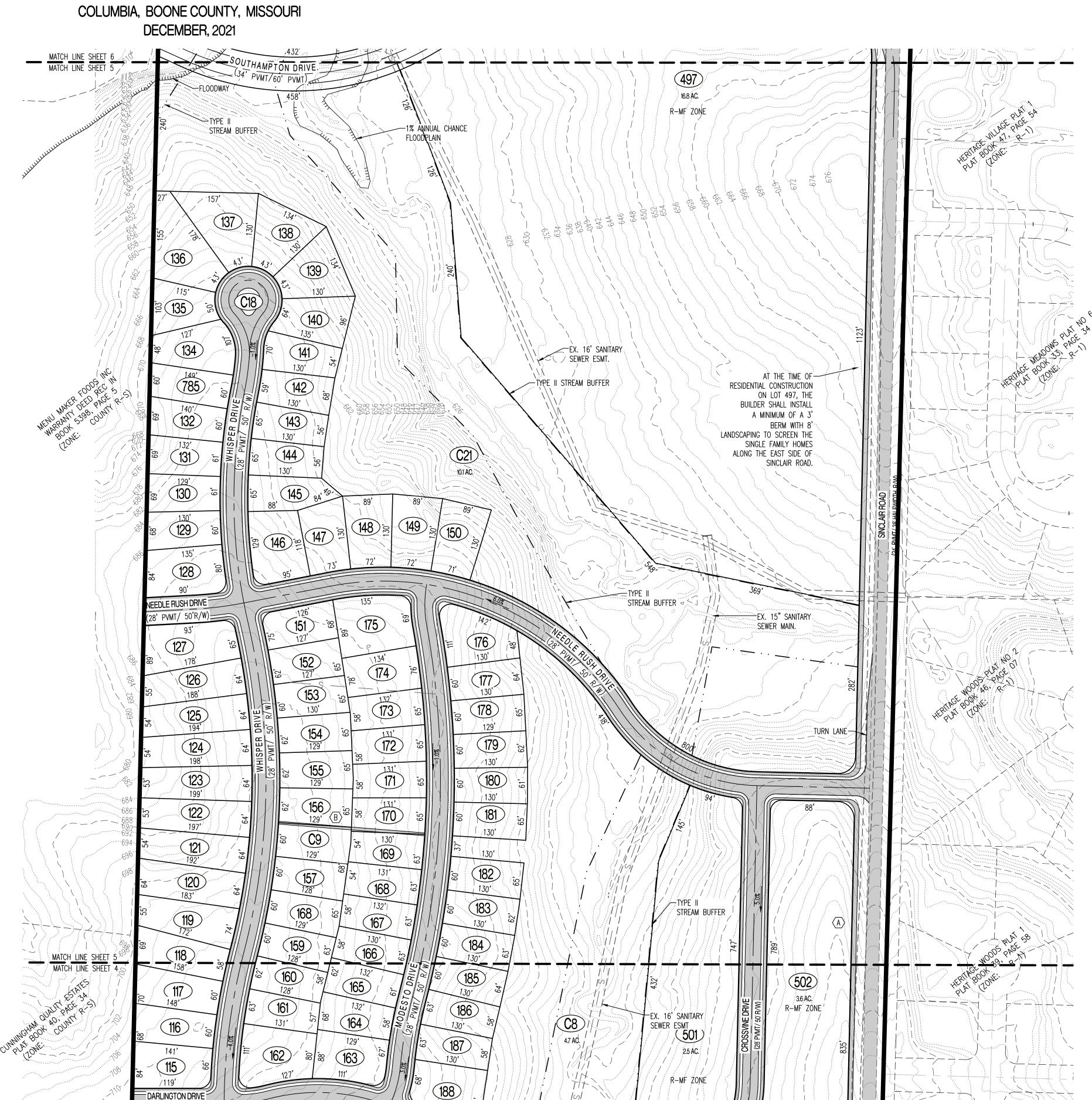




www.crockettengineering.com

(573) 447-0292

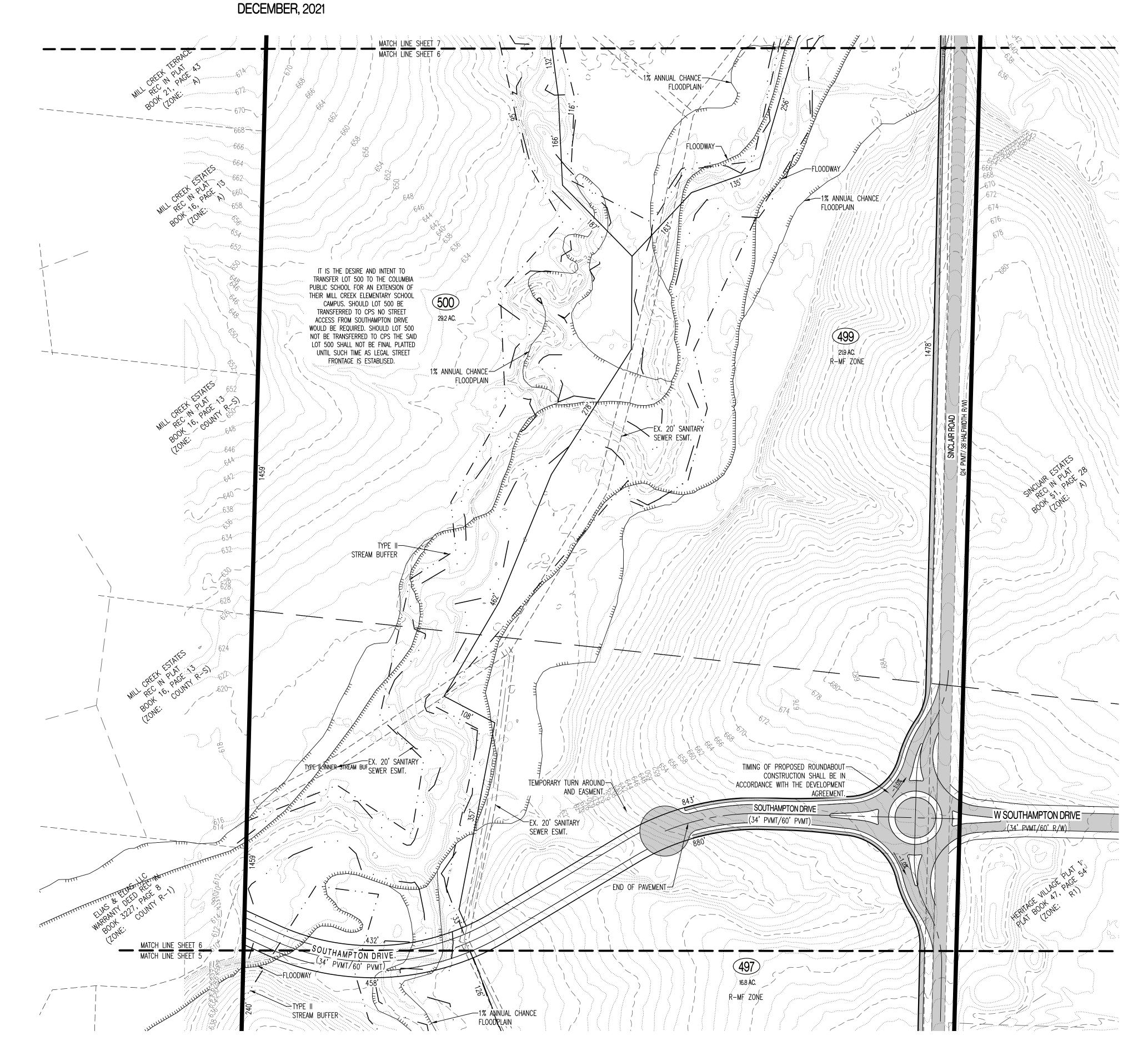




SHEET 5 OF 7

PRELIMINARY PLAT FOR LEGACY FARMS

A MAJOR SUBDIVISION LOCATED IN SECTION 34, TOWNSHIP 48 NORTH, RANGE 13 WEST & THE NORTHWEST QUARTER OF SECTION 3, TOWNSHIP 47 NORTH, RANGE 13 WEST. COLUMBIA, BOONE COUNTY, MISSOURI

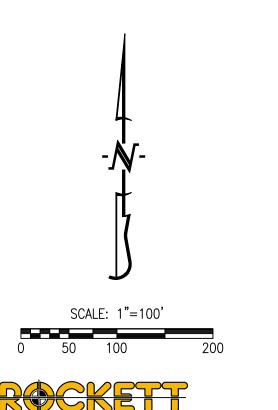


1. ALL PUBLIC SANITARY SEWER EXTENSIONS SHALL BE MINIMUM OF 8" DIAMETER. SEWERS NOT CONSTRUCTED ALONG FRONTS OF LOTS TO BE LOCATED WITHIN 16 FOOT WIDE EASEMENTS OR EASEMENTS EQUAL TO THE DEPTH OF THE SEWER IF SEWER IS GREATER THAN 16 FEET. NO

- SEWER TAPS WILL BE GREATER THAN 20 FEET. A PORTION OF THIS TRACT IS LOCATED WITHIN A SPECIAL FLOOD HAZARD ZONE AE, AS DESCRIBED IN SECTION 29-2.3(d)(4)(i) OF THE CODE OF ORDINANCES AND SHOWN ON THE F.E.M.A. FIRM MAP PANEL
- 5. THE STREET R/W SHALL BE 50 FOOT WIDE, UNLESS OTHERWISE NOTED.

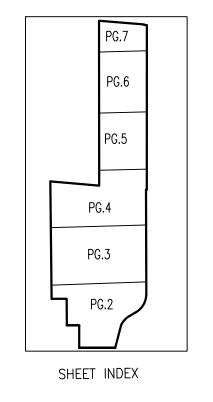
#29019C0286E,29019C0270E AND 29019C0290E DATED APRIL 19, 2017.

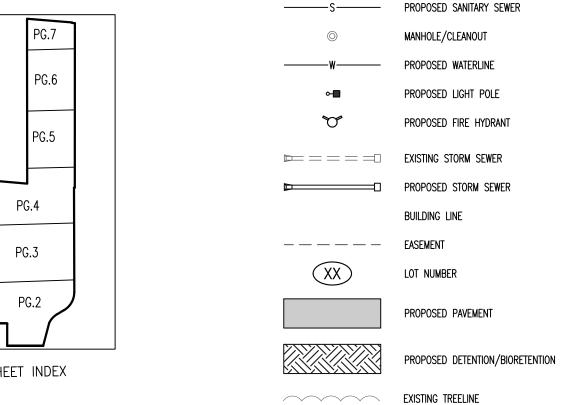
- 4. NATURAL GAS DISTRIBUTION TO BE DESIGNED BY AMEREN.
- 5. WATER DISTRIBUTION TO BE DESIGNED BY THE CITY OF COLUMBIA WATER
- 6. ELECTRIC DISTRIBUTION TO BE DESIGNED BY THE BOONE ELECTRIC COOPERATIVE.
- 7. LOT NUMBERS SHOWN ARE FOR INVENTORY PURPOSES ONLY.
- 8. THE PROPOSED ZONING OF THIS TRACT IS R-1, R-MF AND M-N.
- 9. THIS PLAT CONTAINS 383.38 ACRES.
- 10. A 5' SIDEWALK SHALL BE CONSTRUCTED ALONG BOTH SIDES OF ALL INTERNAL STREETS. THERE SHALL BE AN 8 FOOT PEDWAY ALONG THE WEST SIDE OF SINCLAIR ROAD. SAID PEDWAY SHALL BE CONSTRUCTED AT THE TIME OF EACH ADJACENT LOT IS BUILT ON.
- 11. REGULATED STREAM BUFFER EXISTS ON THIS TRACT OF AND REGULATED BY THE STREAM BUFFER REQUIREMENTS IN SECTION 12A-230, ARTICLE X OF THE CITY OF COLUMBIA CODE OF ORDINANCES AS SHOWN BY THE COLUMBIA USGS QUADRANGLE MAP.
- 12. LOT C1-C21 ARE COMMON LOTS AND ARE TO BE TRANSFERRED TO THE HOME OWNERS ASSOCIATION AND ARE TO BE USED FOR GREENSPACE, AMENITIES, SIGNAGE, SIDEWALKS, TRAILS AND/OR STORM WATER MANAGEMENT PURPOSES. THE HOME OWNERS ASSOCIATION SHALL BE RESPONSIBLE FOR ALL MAINTENANCE OF SAID BMP'S. LOT C6 IS INTENDED TO BE USED FOR SWIMMING POOL, PLAYGROUND, BALL FIELD,
- 13. THE INTENT FOR THIS DEVELOPMENT IS TO BE DEVELOPED IN MULTIPLE
- 14. ALL STORM SEWER AND WATER QUALITY DESIGN SHALL MEET THE CITY OF COLUMBIA STORM WATER MANUAL AND DESIGN REGULATIONS.
- 15. THERE SHALL BE NO DIRECT DRIVEWAY ACCESS FROM ANY LOT ONTO SINCLAIR ROAD OR CRABAPPLE LANE. EXCEPT FOR LOTS C6 AND 496 WHICH SHALL HAVE ACCESS TO CRABAPPLE LANE AND LOTS 497, 498 AND 499 WHICH SHALL HAVE ACCESS TO SINCLAIR ROAD.
- 16. THERE SHALL BE A 20' UTILITY EASEMENT ALONG SINCLAIR ROAD.
- 17. THE WATERLINE IN THE EXISTING 20 FOOT WATERLINE EASEMENT SHALL REMAIN IN PLACE WHERE POSSIBLE. THIS WATERLINE MAY BE RELOCATED AS NEEDED AT THE DEVELOPERS EXPENSE. ANY RELOCATION SHALL BE WITH THE APPROVAL OF CPWSD#1.
- 18. A 50-FOOT WIDE TRAIL EASEMENT SHALL BE DEDICATED ON THE FINAL PLAT THAT DEDICATES SAID TRAIL EASEMENT ALONG THE MILL CREEK. SAID EASEMENT SHALL BE LOCATED INSIDE THE DEDICATED STREAM BUFFER AND LOCATED MORE SPECIFICALLY ON LOTS 498, 500 AND/OR
- 19. THE CONNECTIVITY INDEX FOR THIS PLAT IS 1.653.
- 20. 10-FOOT PEDESTRIAN EASEMENTS SHALL BE GRANTED AS SHOWN TO PROVIDE PEDESTRIAN CONNECTIVITY WITHIN THE DEVELOPMENT. A 6-FOOT WIDE SIDEWALK SHALL BE CONSTRUCTED WITHIN SAID EASEMENT. SAID SIDEWALKS SHALL BE CONSTRUCTED IN PHASES WITH EACH SEGMENT BEING BUILT WHEN THE FIRST ADJACENT HOME IS CONSTRUCTED. SIDEWALK SHALL BE CONSTRUCTED PRIOR TO OCCUPANCY PERMIT FOR ADJACENT LOT. NOTWITHSTANDING THE FOREGOING, IN THE EVENT A HOME IS NOT CONSTRUCTED ON ONE OR MORE OF THE LOTS ADJACENT TO A PEDESTRIAN EASEMENT WITHIN A PERIOD OF FIVE (5) YEARS FOLLOWING APPROVAL OF THE FINAL PLAT FOR THAT PHASE OF THE DEVELOPMENT, THE 6 FOOT SIDEWALK SHALL BE CONSTRUCTED BY THE OWNER(S) OF THE LOTS ADJACENT TO SUCH PEDESTRIAN EASEMENT PRIOR TO THE CONSTRUCTION OF THE ADJACENT HOME. THE MAINTENANCE OF THESE SIDEWALKS SHALL BE THE RESPONSIBILITY OF THE HOA. SIDEWALKS ON COMMON LOTS SHALL BE CONSTRUCTED AT THE TIME OF STREET CONSTRUCTION WITH SAID PLAT.



1000 W. Nifong Blvd., Building 1 Columbia, Missouri 65203 (573) 447-0292

www.crockettengineering.com





TIMOTHY D. CROCKETT - PE-2004000775

EXISTING 2FT CONTOUR

— — −820− — EXISTING 10FT CONTOUR

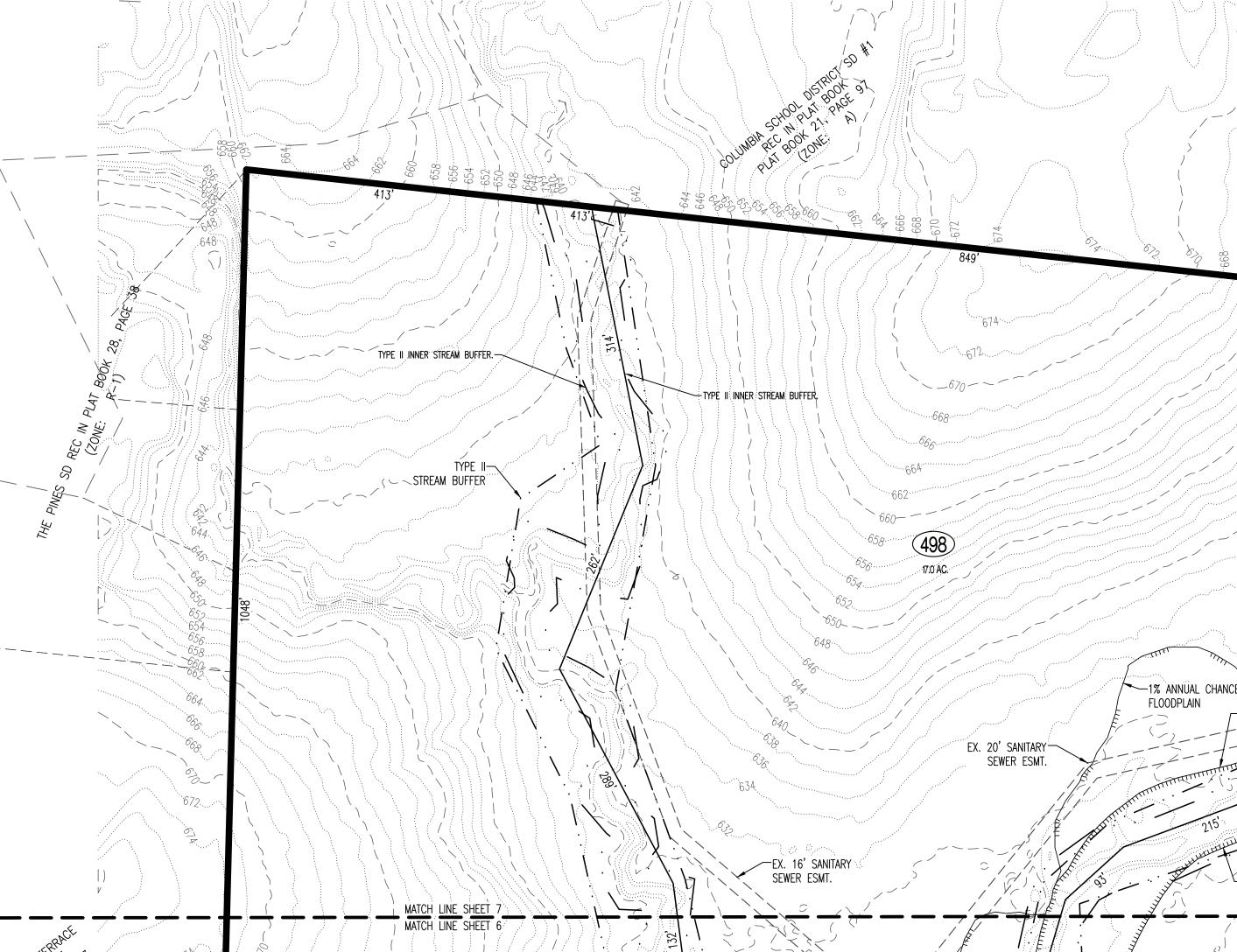
- -- -S- -- EXISTING SANITARY SEWER

LEGEND:

PRELIMINARY PLAT FOR LEGACY FARMS

A MAJOR SUBDIVISION LOCATED IN SECTION 34, TOWNSHIP 48 NORTH, RANGE 13 WEST & THE NORTHWEST QUARTER OF SECTION 3, TOWNSHIP 47 NORTH, RANGE 13 WEST.

COLUMBIA, BOONE COUNTY, MISSOURI DECEMBER, 2021



FLOODPLAIN/

IT IS THE DESIRE AND INTENT TO TRANSFER LOT 500 TO THE COLUMBIA PUBLIC SCHOOL FOR AN EXTENSION OF THEIR MILL CREEK ELEMENTARY SCHOOL CAMPUS. SHOULD LOT 500 BE TRANSFERRED TO CPS NO STREET ACCESS FROM SOUTHAMPTON DRIVE WOULD BE REQUIRED. SHOULD LOT 500

NOT BE TRANSFERRED TO CPS THE SAID LOT 500 SHALL NOT BE FINAL PLATTED UNTIL SUCH TIME AS LEGAL STREET FRONTAGE IS ESTABLISED.

FLOODPLAIN

EX. 20' SANITARY SEWER ESMT.

-1% ANNUAL CHANCE FLOODPLAIN

499

21.9 AC. /

R-MF ZONE

1% ANNUAL CHANCE-

1000 W. Nifong Blvd., Building 1 Columbia, Missouri 65203

(573) 447-0292

www.crockettengineering.com JOB#140132 PG.4

PG.3

PG.2

SHEET INDEX

1. ALL PUBLIC SANITARY SEWER EXTENSIONS SHALL BE MINIMUM OF 8" DIAMETER. SEWERS NOT CONSTRUCTED ALONG FRONTS OF LOTS TO BE LOCATED WITHIN 16 FOOT WIDE EASEMENTS OR EASEMENTS EQUAL TO THE DEPTH OF THE SEWER IF SEWER IS GREATER THAN 16 FEET. NO SEWER TAPS WILL BE GREATER THAN 20 FEET.

A PORTION OF THIS TRACT IS LOCATED WITHIN A SPECIAL FLOOD HAZARD ZONE AE, AS DESCRIBED IN SECTION 29-2.3(d)(4)(i) OF THE CODE OF ORDINANCES AND SHOWN ON THE F.E.M.A. FIRM MAP PANEL

#29019C0286E,29019C0270E AND 29019C0290E DATED APRIL 19, 2017.

3. THE STREET R/W SHALL BE 50 FOOT WIDE, UNLESS OTHERWISE NOTED.

4. NATURAL GAS DISTRIBUTION TO BE DESIGNED BY AMEREN.

5. WATER DISTRIBUTION TO BE DESIGNED BY THE CITY OF COLUMBIA WATER & LIGHT.

6. ELECTRIC DISTRIBUTION TO BE DESIGNED BY THE BOONE ELECTRIC

COOPERATIVE.

7. LOT NUMBERS SHOWN ARE FOR INVENTORY PURPOSES ONLY.

THE TIME OF EACH ADJACENT LOT IS BUILT ON.

8. THE PROPOSED ZONING OF THIS TRACT IS R-1, R-MF AND M-N.

9. THIS PLAT CONTAINS 383.38 ACRES. 10. A 5' SIDEWALK SHALL BE CONSTRUCTED ALONG BOTH SIDES OF ALL INTERNAL STREETS. THERE SHALL BE AN 8 FOOT PEDWAY ALONG THE WEST SIDE OF SINCLAIR ROAD. SAID PEDWAY SHALL BE CONSTRUCTED AT

REGULATED STREAM BUFFER EXISTS ON THIS TRACT OF AND REGULATED BY THE STREAM BUFFER REQUIREMENTS IN SECTION 12A-230, ARTICLE X OF THE CITY OF COLUMBIA CODE OF ORDINANCES AS SHOWN BY THE

COLUMBIA USGS QUADRANGLE MAP. 12. LOT C1-C21 ARE COMMON LOTS AND ARE TO BE TRANSFERRED TO THE HOME OWNERS ASSOCIATION AND ARE TO BE USED FOR GREENSPACE, AMENITIES, SIGNAGE, SIDEWALKS, TRAILS AND/OR STORM WATER MANAGEMENT PURPOSES. THE HOME OWNERS ASSOCIATION SHALL BE RESPONSIBLE FOR ALL MAINTENANCE OF SAID BMP'S. LOT C6 IS

INTENDED TO BE USED FOR SWIMMING POOL, PLAYGROUND, BALL FIELD,

13. THE INTENT FOR THIS DEVELOPMENT IS TO BE DEVELOPED IN MULTIPLE 14. ALL STORM SEWER AND WATER QUALITY DESIGN SHALL MEET THE CITY OF

COLUMBIA STORM WATER MANUAL AND DESIGN REGULATIONS. 15. THERE SHALL BE NO DIRECT DRIVEWAY ACCESS FROM ANY LOT ONTO SINCLAIR ROAD OR CRABAPPLE LANE. EXCEPT FOR LOTS C6 AND 496

WHICH SHALL HAVE ACCESS TO CRABAPPLE LANE AND LOTS 497, 498 AND 499 WHICH SHALL HAVE ACCESS TO SINCLAIR ROAD.

16. THERE SHALL BE A 20' UTILITY EASEMENT ALONG SINCLAIR ROAD. 17. THE WATERLINE IN THE EXISTING 20 FOOT WATERLINE EASEMENT SHALL REMAIN IN PLACE WHERE POSSIBLE. THIS WATERLINE MAY BE RELOCATED AS NEEDED AT THE DEVELOPERS EXPENSE. ANY RELOCATION SHALL BE

SAID EASEMENT SHALL BE LOCATED INSIDE THE DEDICATED STREAM

LEGEND:

EXISTING 2FT CONTOUR

PROPOSED LIGHT POLE

BUILDING LINE

LOT NUMBER

PROPOSED PAVEMENT

PROPOSED DETENTION/BIORETENTION

PROPOSED FIRE HYDRANT

- - -820- - Existing 10FT contour

- -- -S- -- EXISTING SANITARY SEWER

ightharpoonup = = = = = Existing storm sewer

□ PROPOSED STORM SEWER

— — — — EASEMENT

EXISTING TREELINE

TIMOTHY D. CROCKETT - PE-2004000775

XX

18. A 50-FOOT WIDE TRAIL EASEMENT SHALL BE DEDICATED ON THE FINAL PLAT THAT DEDICATES SAID TRAIL EASEMENT ALONG THE MILL CREEK.

BUFFER AND LOCATED MORE SPECIFICALLY ON LOTS 498, 500 AND/OR

WITH THE APPROVAL OF CPWSD#1.

CONSTRUCTION WITH SAID PLAT.

19. THE CONNECTIVITY INDEX FOR THIS PLAT IS 1.653. 20. 10-FOOT PEDESTRIAN EASEMENTS SHALL BE GRANTED AS SHOWN TO B PROVIDE PEDESTRIAN CONNECTIVITY WITHIN THE DEVELOPMENT. A 6-FOOT WIDE SIDEWALK SHALL BE CONSTRUCTED WITHIN SAID EASEMENT. SAID SIDEWALKS SHALL BE CONSTRUCTED IN PHASES WITH EACH SEGMENT BEING BUILT WHEN THE FIRST ADJACENT HOME IS CONSTRUCTED. SIDEWALK SHALL BE CONSTRUCTED PRIOR TO OCCUPANCY PERMIT FOR ADJACENT LOT. NOTWITHSTANDING THE FOREGOING, IN THE EVENT A HOME IS NOT CONSTRUCTED ON ONE OR MORE OF THE LOTS ADJACENT TO A

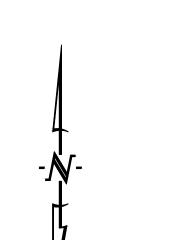
PEDESTRIAN EASEMENT WITHIN A PERIOD OF FIVE (5) YEARS FOLLOWING

APPROVAL OF THE FINAL PLAT FOR THAT PHASE OF THE DEVELOPMENT, THE 6 FOOT SIDEWALK SHALL BE CONSTRUCTED BY THE OWNER(S) OF

THE LOTS ADJACENT TO SUCH PEDESTRIAN EASEMENT PRIOR TO THE

COMMON LOTS SHALL BE CONSTRUCTED AT THE TIME OF STREET

CONSTRUCTION OF THE ADJACENT HOME. THE MAINTENANCE OF THESE SIDEWALKS SHALL BE THE RESPONSIBILITY OF THE HOA. SIDEWALKS ON



SCALE: 1"=100'