
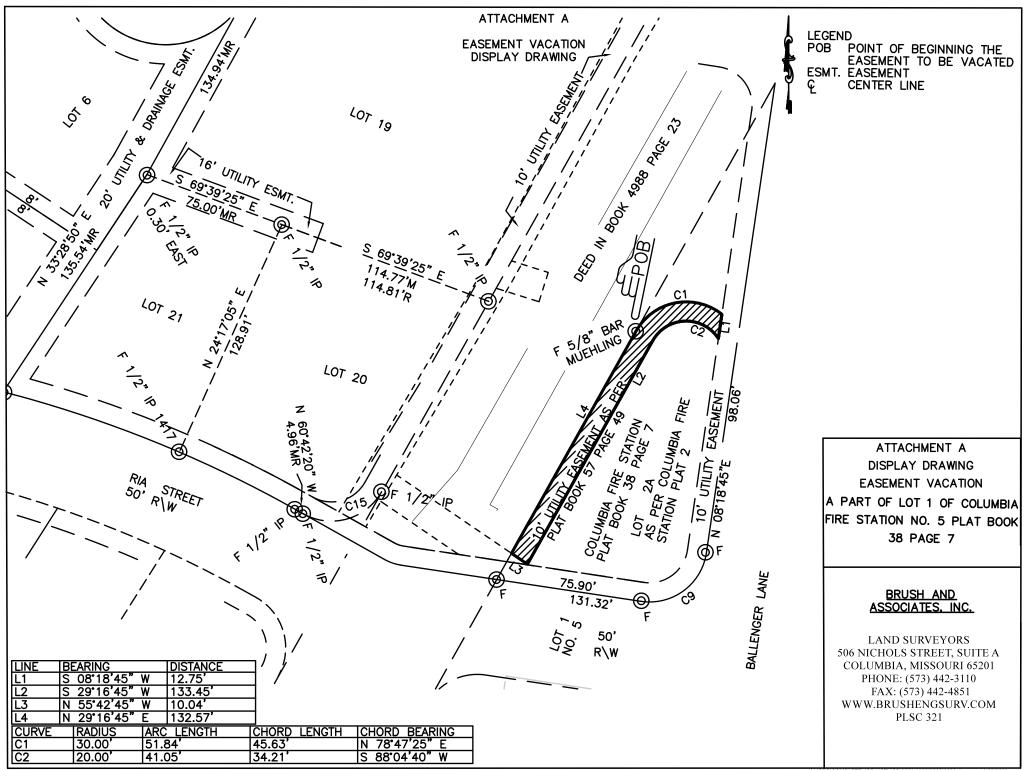
#### DESCRIPTION

A PART OF AN EASEMENT LOCATED IN THE SOUTHEAST QUARTER OF THE SOUTHEAST QUARTER OF SECTION 4, TOWNSHIP 48 NORTH, RANGE 12 WEST, CITY OF COLUMBIA, BOONE COUNTY, MISSOURI, AND BEING PART OF THE TRACT DESCRIBED BY THE DEED IN 5802 PAGE 3 OF THE BOONE COUNTY RECORDS ALSO BEING PART OF LOT 1 COLUMBIA FIRE STATION NO. 5 AS SHOWN IN PLAT BOOK 38 PAGE 7 OF THE BOONE COUNTY RECORDS SAID EASEMENT BEING MORE PARTICULARLY DESCRIBED AS FOLLOWS:

BEGINNING AT THE NORTHWEST CORNER OF SAID LOT 1; THENCE WITH THE NORTH LINE OF SAID LOT 1 51.84 FEET WITH A CURVE TO THE RIGHT, CURVE RADIUS 30.00 FEET, CHORD N 78°47'25"E, 45.63 FEET; THENCE LEAVING SAID NORTH LINE S 08°18'45"W, 12.75 FEET; THENCE 41.05 FEET WITH A NON TANGENT CURVE TO THE LEFT, CURVE RADIUS 20.00 FEET, CHORD S 88°04'40"W, 34.21 FEET; THENCE S 29°16'45"W, 133.45 FEET; THENCE N 55°42'45"W, 10.04 FEET; THENCE N 29°16'45"E, 132.57 FEET TO THE POINT OF BEGINNING AND CONTAINING 0.04 ACRES OR 1793 SQ. FT..





X:\JOBS\COMPLETE JOB LIST\JOB 9000-9999\9632\9632.dwg 10/23/2023

### DESCRIPTION

A PART OF AN EASEMENT LOCATED IN THE SOUTHEAST QUARTER OF THE SOUTHEAST QUARTER OF SECTION 4, TOWNSHIP 48 NORTH, RANGE 12 WEST, CITY OF COLUMBIA, BOONE COUNTY, MISSOURI, AND BEING PART OF THE TRACT DESCRIBED BY THE DEED IN 2622 PAGE 35 AND BEING PART OF THE TRACT DESCRIBED BY THE DEED IN BOOK 5802 PAGE 3 BOTH OF THE BOONE COUNTY RECORDS ALSO BEING PART OF LOT 18 OF MATAORA SUBDIVISION – PLAT #2 AS SHOWN IN PLAT BOOK 32 PAGE 7 OF THE BOONE COUNTY RECORDS SAID EASEMENT BEING MORE PARTICULARLY DESCRIBED AS FOLLOWS:

STARTING AT THE NORTHWEST CORNER OF SAID LOT 18; THENCE WITH THE NORTH LINE OF SAID LOT 18 S 81°03'10"E, 189.47' FEET TO THE POINT OF BEGINNING;

THENCE FROM THE POINT OF BEGINNING S 81°03'10"E, 10.53 FEET TO THE NORTHEAST CORNER OF SAID LOT 18; THENCE WITH THE EAST LINE OF SAID LOT 18 16.69 FEET WITH A NON TANGENT CURVE TO THE RIGHT, CURVE RADIUS 2795.36 FEET, CHORD S 27°26'50"W, 16.69 FEET; THENCE S 33°52'50"W, 112.63 FEET; THENCE N 29°15'50"E, 27.81 FEET; THENCE 96.18 FEET WITH A CURVE TO THE LEFT, CURVE RADIUS 2885.36 FEET, CHORD N 28°19'25"E, 95.18 FEET TO THE POINT OF BEGINNING AND CONTAINING 0.02 ACRES OR 664 SQUARE FEET.

### LEGAL DESCRIPTION FOR UTILITY EASEMENT VACATION UTILITY ESMT. ON LOT 18 MATAORA SUBDIVISION PLAT 2 PLAT BOOK 32 PAGE 7

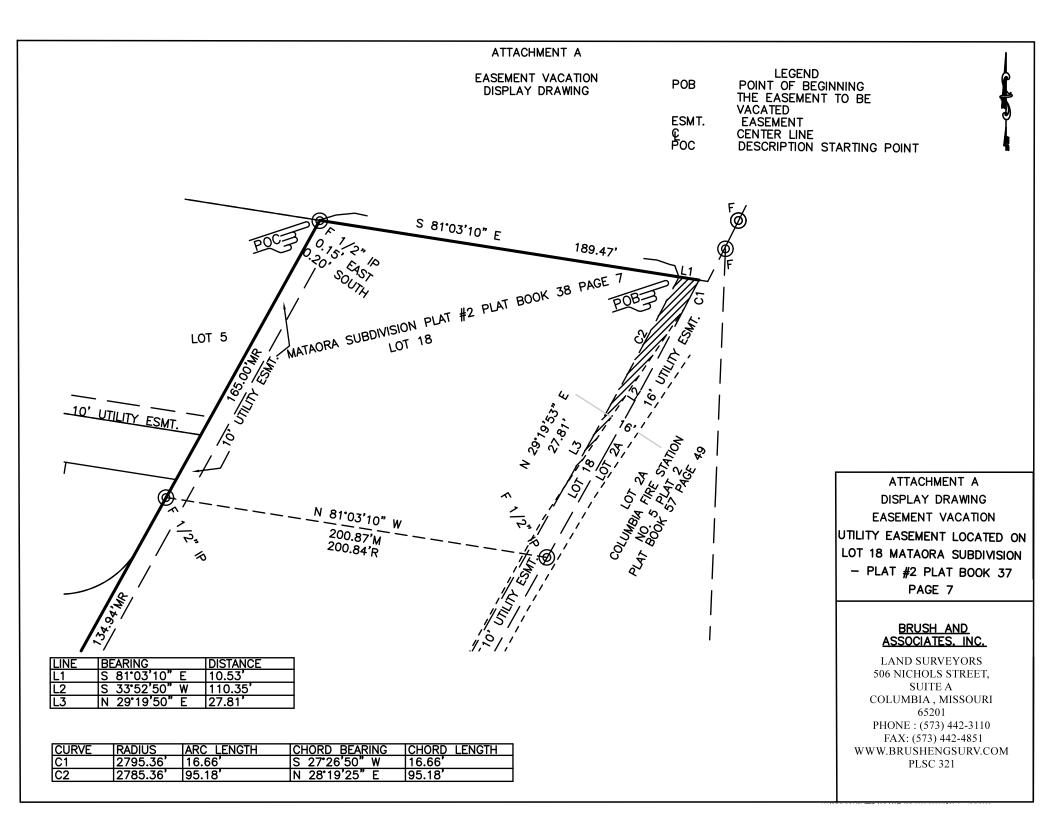
A TRACT LOCATED IN THE SOUTHEAST QUARTER OF SECTION 4, TOWNSHIP 48 NORTH, RANGE 12 WEST, CITY OF COLUMBIA, BOONE COUNTY, MISSOURI

# BRUSH AND ASSOCIATES, INC. 506 NICHOLS STREET, SUITE A

COLUMBIA, MISSOURI 65201 PHONE: (573)442-3110 FAX (573) 442-4851 WWW.BRUSHENGSURV.COM

PLSC 321

KEVIN M. SCHWEIKERT PLS 2013020068 DATE: FEBRUT



### DESCRIPTION

A PART OF AN EASEMENT LOCATED IN THE SOUTHEAST QUARTER OF THE SOUTHEAST QUARTER OF SECTION 4, TOWNSHIP 48 NORTH, RANGE 12 WEST, CITY OF COLUMBIA, BOONE COUNTY, MISSOURI, AND BEING PART OF THE TRACT DESCRIBED BY THE DEED IN BOOK 2622 PAGE 35 OF THE BOONE COUNTY RECORDS ALSO BEING PART OF LOT 19, LOT 20 AND LOT 21 OF MATAORA SUBDIVISION – PLAT #2 AS SHOWN IN PLAT BOOK 32 PAGE 7 OF THE BOONE COUNTY RECORDS SAID EASEMENT BEING MORE PARTICULARLY DESCRIBED AS FOLLOWS:

STARTING AT THE NORTHWEST CORNER OF SAID LOT 21; THENCE WITH THE NORTH LINE OF SAID LOT 21 S 69°39'25"E, 8.22 FEET; THENCE LEAVING THE NORTH LINE OF SAID LOT 21 N 33°28'50"E, 8.38 FEET TO THE POINT OF BEGINNING:

THENCE FROM THE POINT OF BEGINNING S 69°39'25"E, 84.90 FEET; THENCE S 20°20'35"W, 16.00 FEET; THENCE N 69°39'25"W, 88.65 FEET; THENCE N 33°28'50"E, 16.43 FEET TO THE POINT OF BEGINNING AND CONTAINING 0.03 ACRES OR 1389 SQ. FT..

## LEGAL DESCRIPTION FOR UTILITY EASEMENT VACATION UTILITY ESMT. MATAORA SUBDIVISION PLAT 2 PLAT BOOK 32 PAGE 7

A TRACT LOCATED IN THE SOUTHEAST QUARTER OF SECTION 4, TOWNSHIP 48 NORTH, RANGE 12 WEST, CITY OF COLUMBIA, BOONE COUNTY, MISSOURI



